MCGRIFF CHANNEL

@ SUWANNEE RIVER

Clay McCoy, PhD
Acting Director
RSM Regional Center of Expertise
Jacksonville District

March 9, 2021



CAUTION SHALLOW WATERS CHANNEL NOT MAINTAINED







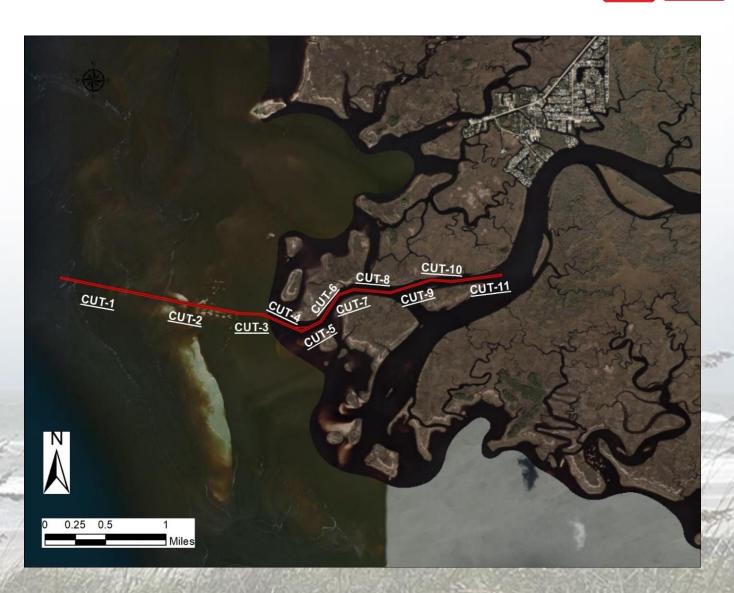
"The views, opinions and findings contained in this report are those of the authors(s) and should not be construed as an official Department of the Army position, policy or decision, unless so designated by other official documentation."





McGriff Channel:

- 6-ft MLLW, 75-feet wide
- 60,000 CY in cuts 1-5
- Last dredged: 1986, 1962
- In-water permit denied:2004



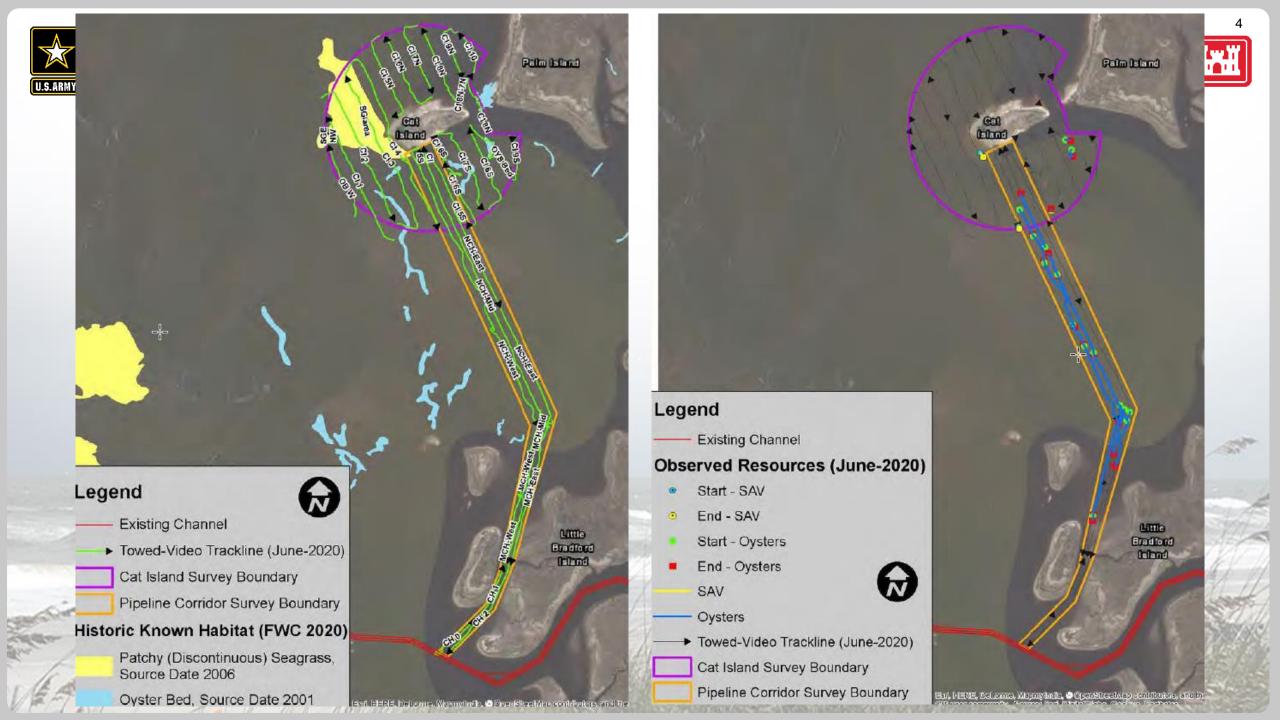


Net shoreline loss since 1967: 19.1 acres





						Little Bradford	Little Bradford
	Α	В	С	Axe	Cat	North	South
1951	1.0	15.5	13.9	7.3	11.7	62.4	38.5
1967	1.0	15.8	14.5	7.3	11.8	63.0	39.5
1972	0.9	15.4	13.6	7.0	10.6	61.8	39.2
1982	0.7	15.5	13.5	6.8	10.8	62.0	39.4
1995	0.5	14.7	12.7	6.4	11.5	60.6	38.7
2003	0.4	14.1	11.6	6.2	10.9	59.4	38.1
2006	0.4	14.2	10.7	5.9	11.2	58.9	36.9
2016	0.2	13.8	9.9	5.8	9.9	57.6	36.7
Avg	0.6	14.8	12.3	6.5	11.0	60.5	38.4
Min	0.2	13.8	9.9	5.8	9.9	57.6	36.7
Max	1.0	15.8	14.5	7.3	11.8	63.0	39.5
SD	0.3	0.7	1.6	0.5	0.6	1.8	1.1
Total Change since							
1967	0.9	2.0	4.7	1.5	1.9	5.4	2.8
*All units	in acres						

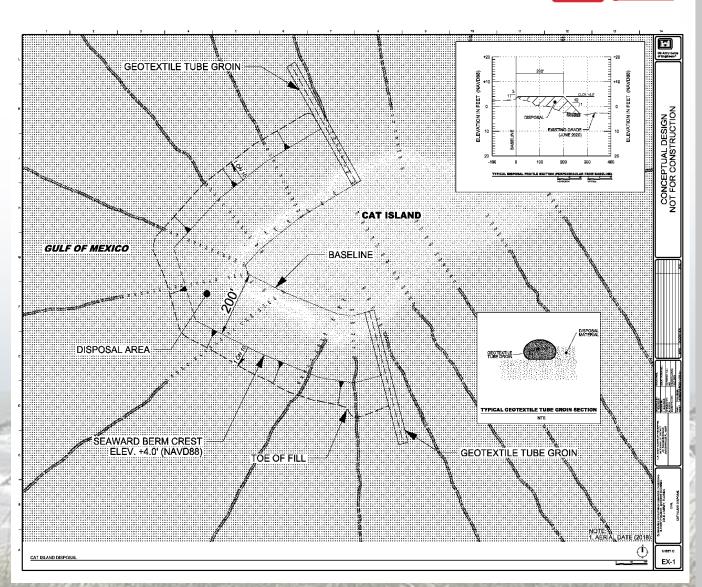






Design

- 50-60,000 CY
- 10 acres bird habitat
- Coordination with:
 - USFWS: Andrew Gude, Katie Conrad
 - FWC: Janell Brush, others
 - UF: Savanna Barry, Peter Frederick
 - FDEP: Tom Kallemeyn, Kim Pearce
 - Dixie County, Suwannee River Chamber of Commerce







Schedule:

Jan 2021: NEPA complete

- Oct 2021: Contract award

Dec 2021: Construction

Project Authority:

Water Resources Development Act of 1999 (P.L. 106-53): federal assumption of maintenance of navigation channel upon determination by the Secretary of the Army that such maintenance is economically justified and environmentally acceptable and that the channel was constructed in accordance with applicable permits and appropriate engineering and design standards.